

Efficient Photometric Models of the Lunar Regolith for Virtual Reality Simulation



Question

Can we generate functionally photorealistic rendering of given lunar terrain geometry at near realtime frame rates (25-30Hz)?

Background



Low Radio Frequency Array on the Lunar Farside (FARSIDE). P.I. of FARSIDE is Jack Burns. Figure is courtesy JPL


- Lunar exploration is resurging. NASA returning to moon by 2024. Proposal for the
- development of a Lunar Gateway Development of radio telescope on lunar farside for exoplanet detection
- Complicated surface construction requirements need robust surface telerobotic exploration/scouting missions.
- Virtual Reality(VR) simulators can help too.
- Generate mission requirements from virtual analog missions.
- Provide training for astronauts.
- Help in operation planning
- Reduce cognitive load on astronauts by intuitive information exchange modalities and distributed autonomy.
- VR simulators must work in real-time framerates(25-30Hz) and render the physics of the environment to meet functional requirements.
- In this work, focus is on methods to render the observed photometric properties of lunar regolith, namely absence of Limb Darkening and Opposition *Effect*(SHOE and CBOE).
- Simulating optical artifacts help give the operator good indicator on glare, can assist in testing SLAM algorithms, create path/operation planners.



a) Limb darkening (sun) Source: B. Inaglory, CC2.5



) No limb darkening (moon) Source: NASA

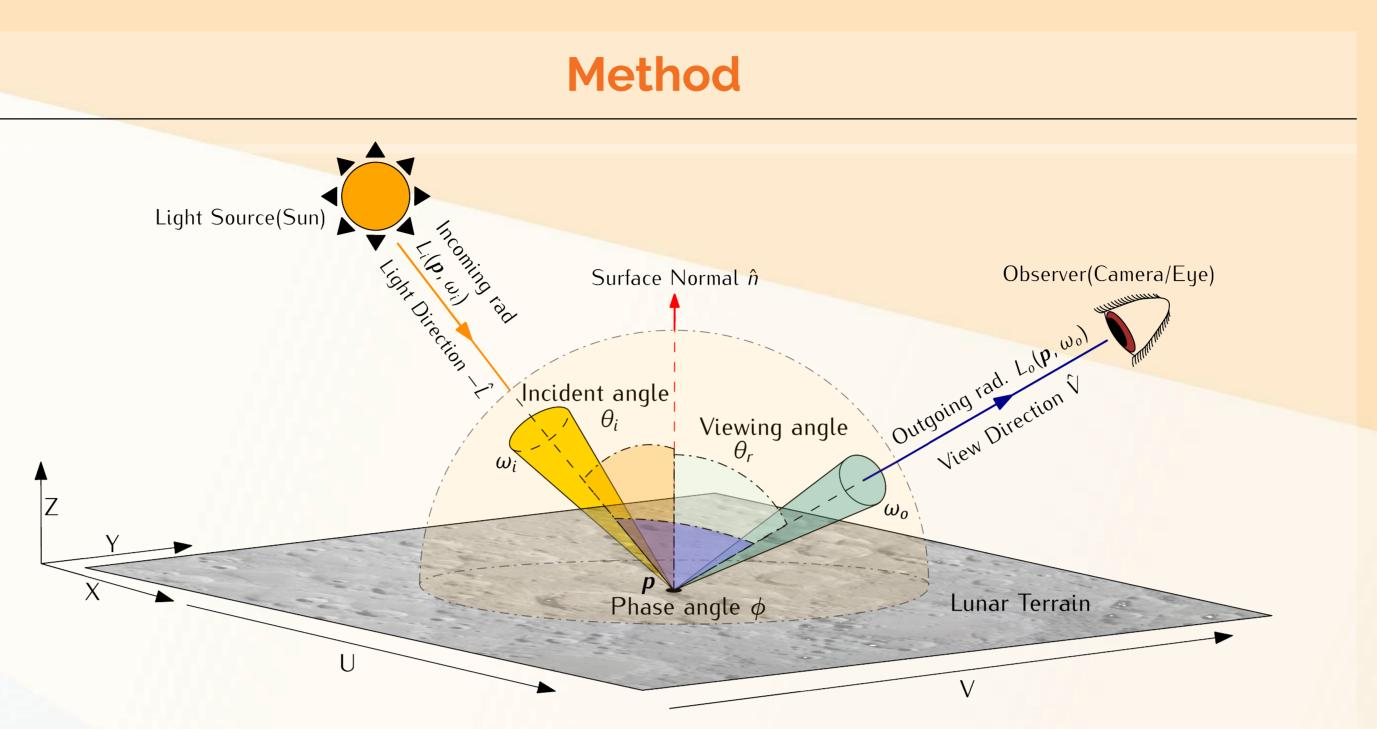


) Opposition effect (moon) Source: NASA

Midhun S. Menon¹ Michael Walker¹ Daniel Szafir¹ Terry Fong² Jack Burns¹

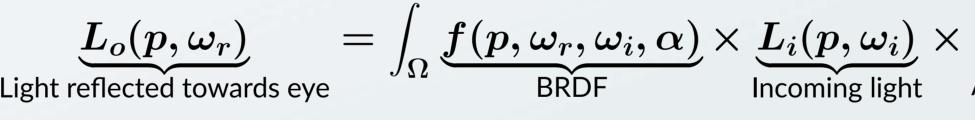
¹University of Colorado Boulder

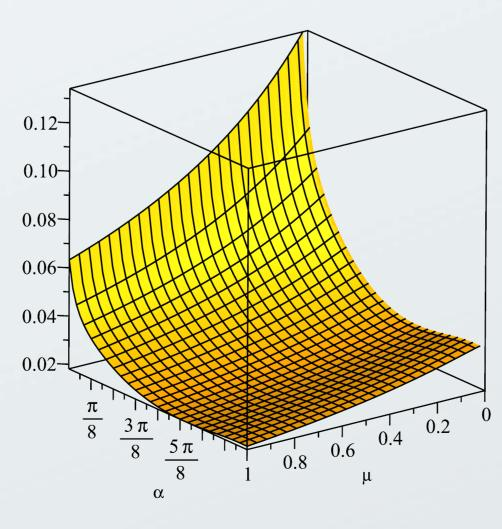
²NASA Ames Research Center



BRDF simulates the reflective response of a surface-material combination. In lunar simulator, BRDF can help better test SLAM algorithms/provide better visual cues to operator to assist in planning

- azimuth and elevation, producing slightly reddish(R:255,G:235,B:238) light. The base terrain is extracted from publicly available Digital Elevation Models (DEM) processed from stereoscopic and photogrammetric processing of Lunar Reconnaissance Orbiter Camera (LROC) - Narrow Angle Camera (NAC) using
- Sun is the single light source modeled as directional light of pre-specified NASA Ames Stereo Pipeline.
- This is synthetically enhanced from $\approx 0.5 m/{
 m pixel}$ resolution to sub-mm resolution by fractal expansion and used as input to VR simulator.
- Surface reflectance modeled by specific Bidirectional Reflectance Distribution *Function* (BRDF) which plug into the rendering equation[1] to generate the scene.





- BRDFs in this case are functions of incident factor $\mu_0 = \cos \theta_i$, view factor $\mu = \cos \theta_r$ and phase angle α & parameters like Single Scattering Albedo(SSA) etc.
- expense-accuracy.

Hapke BRDF for incident factor $\mu_0 = \cos 45^\circ$, viewing factor $0 \le \mu \le 1$ and phase angle $0 \le lpha \le \pi$

- Classical rendering pipeline used-Raytracing avoided because
- SSA of lunar regolith is very low (≈ 0.15) and hence, secondary light sources are much reduced.
- Raytracing is more expensive computationally.


 $imes d\omega_i$ $\underbrace{\mu_0}$

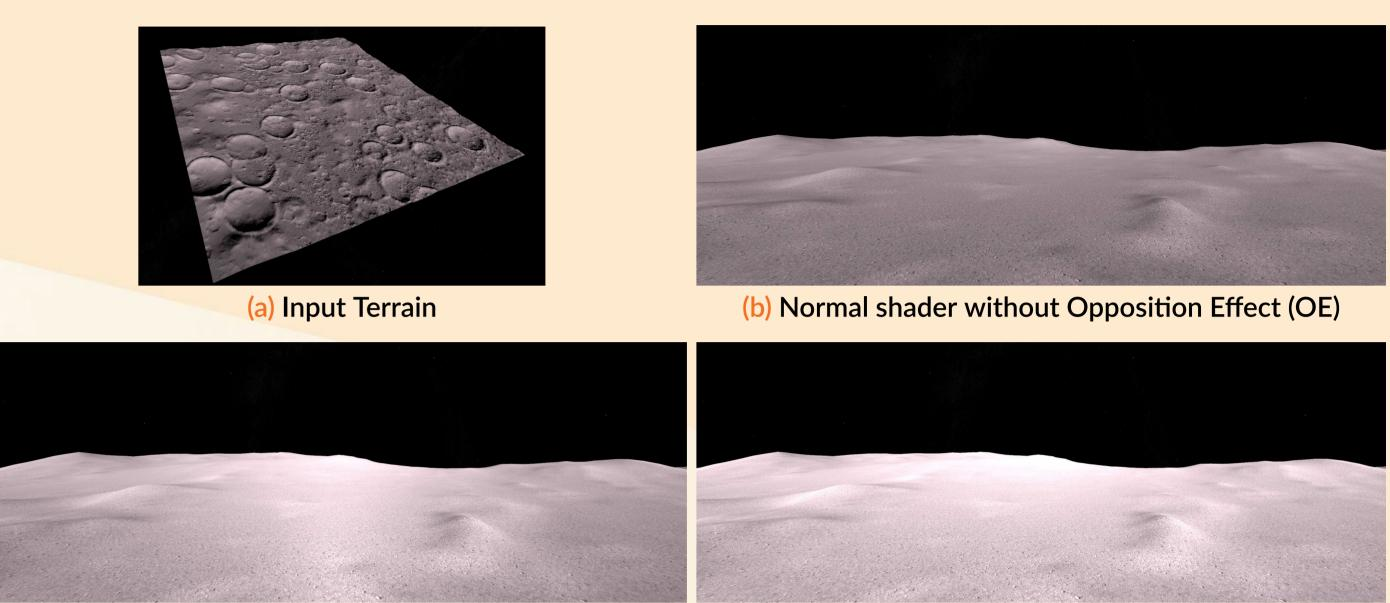
• Two BRDFs have been implemented differing in computational

Hapke model[2]: Expensive but accurate. 5 Hapke parameters derived for Mare Imbrium[3]. Hapke-Lommel-Seeliger model[4]: Less expensive, less accurate. Parameters used from [5].

Physically Based Rendering (PBR) pipeline in Unity3D game engine is used with vertex and fragment shader workflow.

The modelling and rendering was done in Unity3D.






(c) Hapke Shader

Both BRDFs produce visually pleasing effects. The parameters can be easily adjusted in runtime \Rightarrow simulator can be used to create nominal/adversarial tests scenarios on the fly.

- Frame rate studies to be done, functions need to be approximated to reduce computational overhead the same.
- Normalizing factors to conserve energy needs to be incorporated into the BRDFs.
- Investigate using spherical harmonics to approximate incident sunlight to improve speed.
- Employ normal and height maps generated from observed fractal parameters of terrain from earlier missions so as to enhance resolution at rendering level, rather than at mesh level.
- Enhance terrain with sub-5m terrain features(craters, boulders) by sampling from observed Size-Frequency-Distributions[6].
- Employ memory management techniques to dynamically load/unload chunks of terrain to memory on demand.
- [1] James T. Kajiya. The rendering equation. In Proceedings of the 13th Annual Conference on Computer Graphics and Interactive Techniques, SIGGRAPH '86, pages 143--150, New York, NY, USA, 1986. ACM.
- [2] Bruce Hapke. Theory of reflectance and emittance spectroscopy. Cambridge university press, 2012.
- Research: Planets, 119(8):1775--1805, 2014.
- model. In Proceedings of the 28th annual conference on Computer graphics and interactive techniques, pages 399--408. ACM, 2001.
- [4] Bruce W Hapke. A theoretical photometric function for the lunar surface. Journal of Geophysical Research, 68(15):4571--4586, 1963. [5] Henrik Wann Jensen, Frédo Durand, Julie Dorsey, Michael M Stark, Peter Shirley, and Simon Premože. A physically-based night sky
- [6] Grant H Heiken, David T Vaniman, and Bevan M French. Lunar sourcebook-a user's guide to the moon. Research supported by NASA,. Cambridge, England, Cambridge University Press, 1991, 753 p. No individual items are abstracted in this volume., 1991.



Results

(d) Hapke-Lommel-Seeliger Shader

Future work

References

[3] H. Sato, M. S. Robinson, B. Hapke, B. W. Denevi, and A. K. Boyd. Resolved hapke parameter maps of the moon. Journal of Geophysical